


Wind power project Södra Midsjöbanken

Presentation Sopot 27-28 October 2011

Egon Enocksson

Swedish Environmental Protection Agency

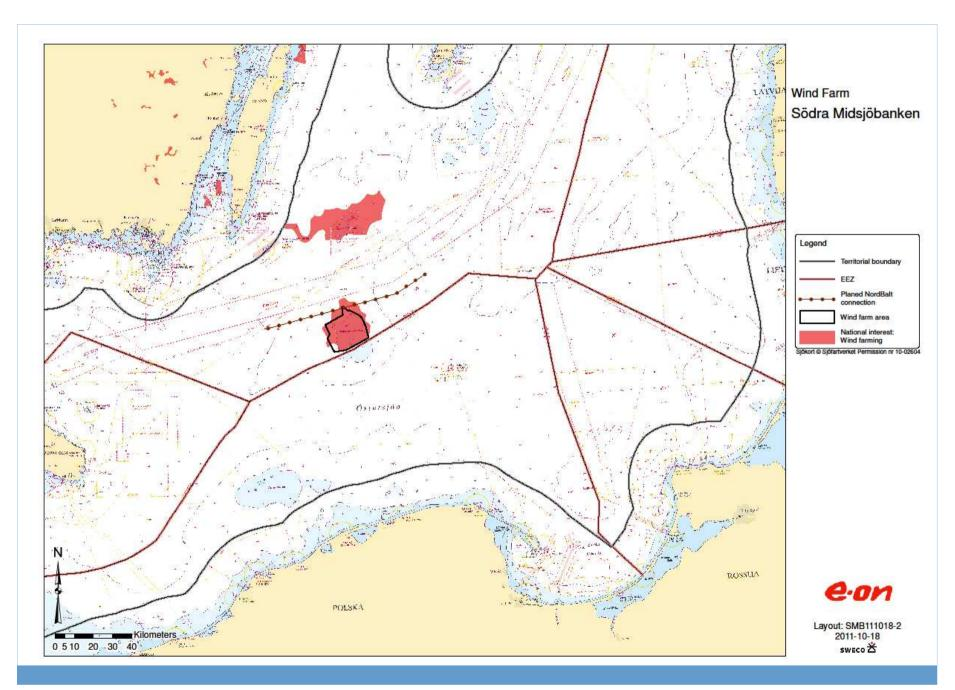


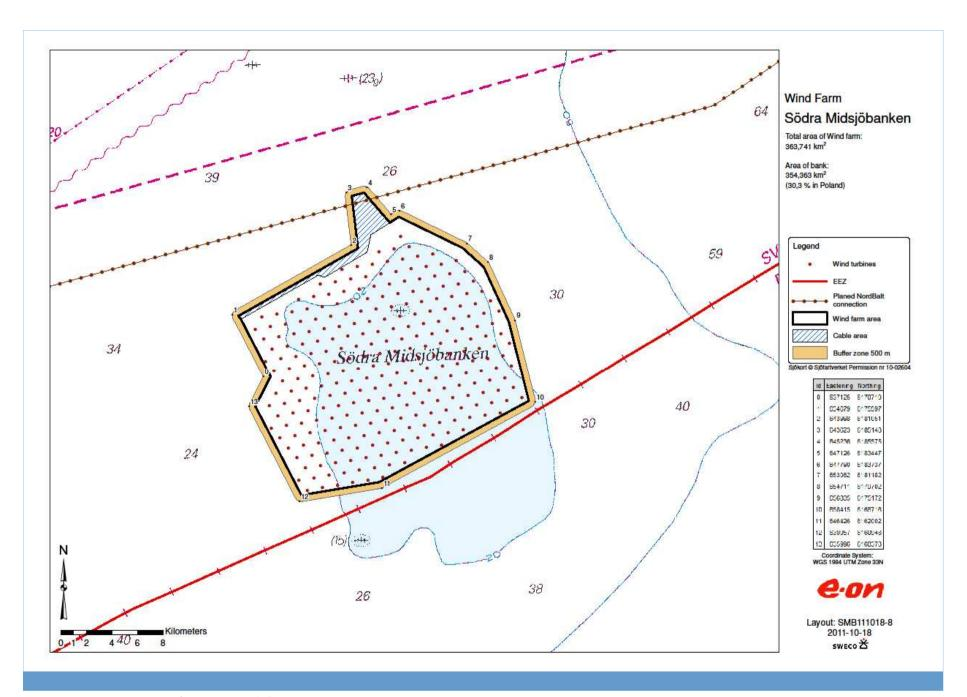




The wind farm summary

- Approximately 300 turbies
- Area of about 320 square km
- Up to 200 m in height
- Capacity up to 1000 MW
- Very close to the Polish EEZ
- Connecting to the Swedish-Lithuanien cable







Notification!?

- Significant adverse tansboundary impact, app1
- Location?
- What kinds of impacts?
- How far? Scope?
- Which countries?



Impacts

- Birds: Finland, Russia
- Fish and Fishery: Polen, Estonia, Lithuania, Latvia, Denmark, Germany, (Finland)
- Ship routes and ship safety, not so obvious, maybe a route to Kleipeda



The noticication

- Wide notification around the Baltic Sea, except Germany
- Worst time, during summer vacation
- 10 weeks 30 June 9 September
- Translated in to all language



Notification result

- Participation: Poland, Finland, Estonia,
- No participation but information about the result: Latvia, Lithuania.
- No participation: Denmark, Russia
- Not so clear in the answer, asked for clarification



Notification result

- Lots of requests and consernes from affected parties
- Questions from the developer:
- The fishery activity in affected countries, article 3 point 6
- Asking for bilateral meetings
- EIA language