



Geneva

WP.6 meeting

European Commission - DG MOVE

12-14 June 2018

Maria Teresa SANZ VILLEGAS

European Commission









CARE database

The CARE data base is an EU initiative

 Council Decision 93/704/EC on the creation of a Community database on road accidents.



Data availability:

- Time series (28 year)
 - 1991 2014 for "old" EU Member states
 - 2001 2017 for new member states
- Countries (32)
 - EU countries
 - EFTA countries





Data on accidents reported by police

- o Accidents: 46 Millions
 - o On public roads with
 - o At least one motor vehicle
 - o At least one injured (material damage are not included)

- o Vehicles involved (59 Millions)
- o Persons involved (98 Millions)





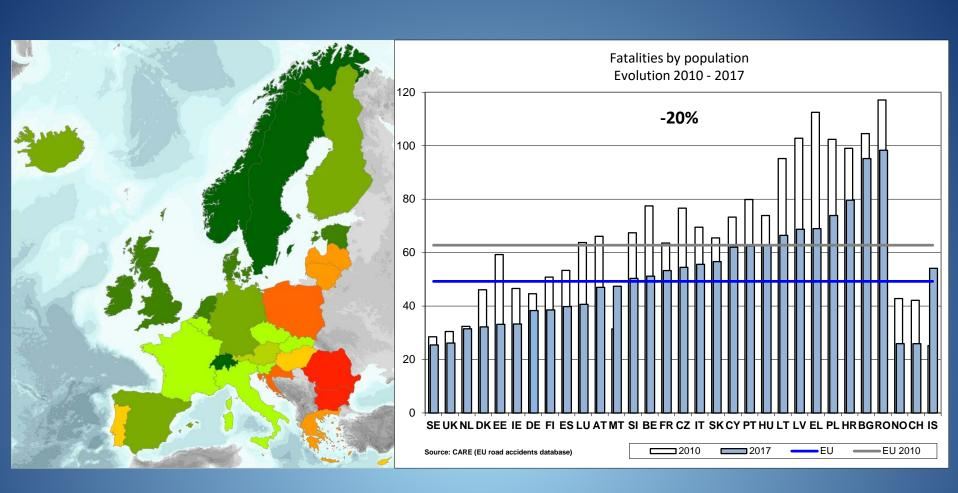


CARE Update

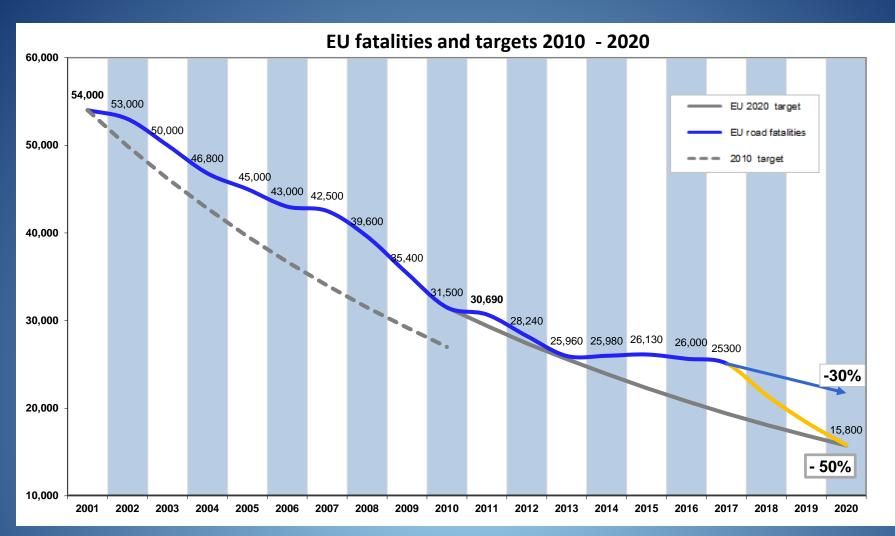
Data availability



Fatality rates 2017



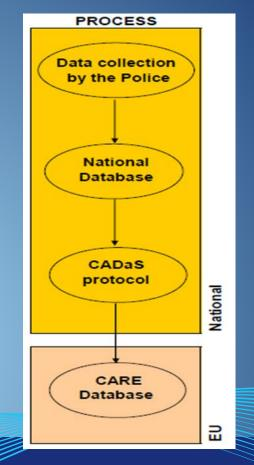
Road fatalities





Data model: CADAS

 CaDAS is a standard model to report road accidents data for each accident on a common way ensuring high quality and homogeneity of the input data











CARE Update

CADaS adoption: Status at 04.2018

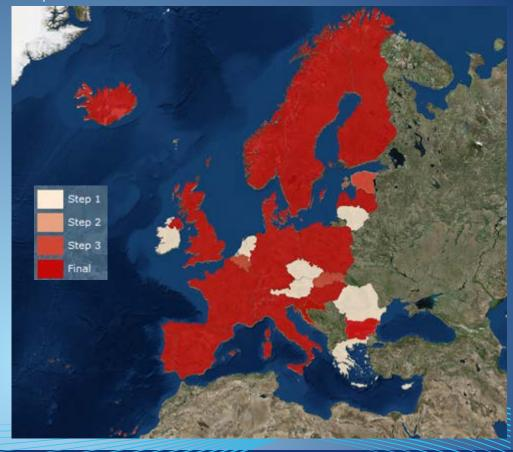
- Status:
 - Final: 20 countries
 - On-going (step2 & 3):3 countries

BE (almost complete), EE, SK

To be started (step 1):8 countries

AT, CY, CZ, EL, IE, LT, NL, RO

→ please, switch to CADaS model for better data quality and variables harmonisation





CADAS glossary



Directorate-General for Mobility and Transport

CARE DATABASE

CaDaS
Common Accident Data Set
CADa

 Date:
 03/06/2013

 Version:
 3.3

 Authors:
 Verma Saurabh (European Dynamics Consultant for the European Commission-OG MOVE)

 Revised by:
 Heymans Luc

 (European Commission-DG MOVE)

Sanz Villegas

(European Commission-DG MOVE)

COMMON ACCIDENT DATA SET Version 3.2 - February 2013 **Table of Contents** Background
 Scope and Purpose 3. Selection criteria for CADaS data 4. CADaS structure. 5. Summary of variables and values. 7. Cadas Load process checklist ... 8. Cadas measurements and calculated objects. 8.1 Correction factors (upto 2010). 8.3 Calculated dimension objects PART 1: ACCIDENT INFORMATION ... A-3 ACCIDENT TIME (H)

A 4 NUTS (Nomenclature of Territorial Units for Statistics) (H) ... A-5 LAU (Local Administrative Units) (H)_ A-6 WEATHER CONDITIONS (H). ACCIDENT TYPE VARIABLES (A-8 - A-12) A-8 ACCIDENTS WITH PEDESTRIANS (L)... A-9 ACCIDENTS WITH PARKED VEHICLES (L) A-10 SINGLE VEHICLE ACCIDENTS (L) ... A-11 AT LEAST TWO VEHICLES - NO TURNING (L) . A-12 AT LEAST TWO VEHICLES - TURNING OR CROSSING (L)

PART 2: ROAD INFORMATION . R-2 ACCIDENT LOCATION - LONGITUDE (L). R-3 E-ROAD (L).... R-4 E-ROAD KILOMETRE (L)... R-5 ROAD FUNCTIONAL CLASS - FIRST ROAD (H) R-6 ROAD FUNCTIONAL CLASS - SECOND ROAD (H). R-9 SPEED LIMIT - FERST ROAD (H) R-10 SPEED LIMIT - SECOND ROAD (H). R-11 MOTORWAY (H). R-12 URBAN AREA (H)... R-13 JUNCTION (H).... R-14 RELATION TO JUNCTION / INTERCHANGE (L) ... R-15 JUNCTION CONTROL (L) R-16 SURFACE CONDITIONS (H) R-19 NUMBER OF LANES (H) R-20 EMERGENCY LANE (L) R-21 MARKINGS (L) R-22 THINNEL (L) R-24 WORK ZONE RELATED (H). PART 3: TRAFFIC UNIT INFORMATION A-1 ACCIDENT ID (H).... U-1 TRAFFIC UNIT ID (H) U-6 ACTIVE SAFETY EQUIPMENT (L).
U-7 VEHICLE DRIVE (L)..... U-8 MAKE (L)..... U-9 MODEL (L).... U-10 REGISTRATION YEAR (H). U-11 TRAFFIC UNIT MANOEUVRE (H). U-12 FIRST POINT OF IMPACT (L) U-13 OBJECT HIT (L) U-14 FIRST OBJECT HIT OFF CARRIAGEWAY (L) U-15 VEHICLE INSURANCE FOR DRIVER/RIDER (L). U-17 REGISTRATION COUNTRY(H)

Version 3.3 February 2013

PART 4: PERSON INFORMATION . A-1 ACCIDENT ID (H) U-1 TRAFFIC UNIT ID (H) P-1 PERSON ID (H). P-2 DATE OF BIRTH (H) P-5 INJURY_SEVERITY_AS_REPORTED(H). P-6 ROAD USER TYPE (H) P-9 ALCOTEST RESULT (H)... P-10 ALCOHOL LEVEL (H)... P-11 DRUG TEST (L). P-12 DRIVING LICENSE ISSUE DATE (H). .102 P-13 DRIVING LICENSE VALIDITY (L) ... P-16 DISTRACTED BY DEVICE (L) 10
P-17 PSYCHOPHYSICAL / PHYSICAL IMPAIRMENT OR CONDITION (L) P-18 TRIP / JOURNEY PURPOSE (L) P-19 Injury MAIS Scale (L).... ANNEX A: Junction at grade diagram . ANNEX B: Interchange diagram ANNEX C: Accident type sketches... ANNEX D: E - roads ANNEX E: Active safety equipment systems

ANNEX F: Unmatching national definition to CADaS definitions...



Version 3.3 February 2013 3/15






Version 3.3 February 2013 5/133

CADa

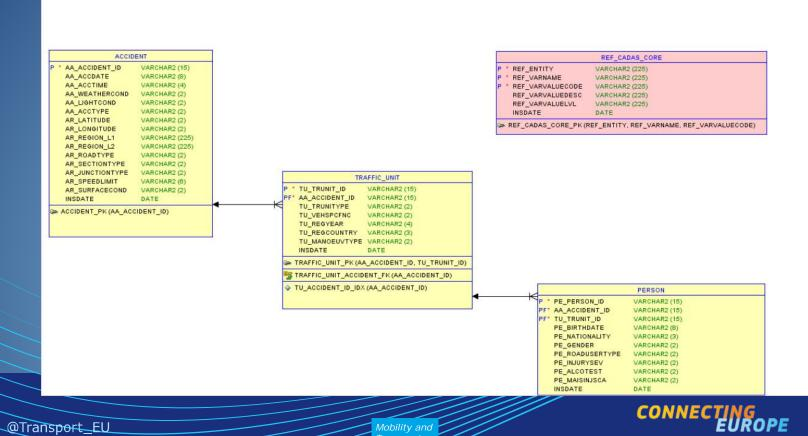


CADAS model:





Reduce CADAS model:



Mobility and



Reduce CADAS model:

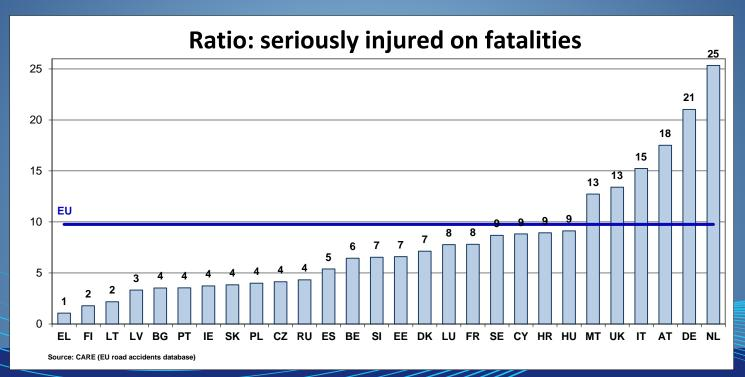
ACCIDENT					
Column name	Meaning	CADAS CORRESPONDENCE	Values		
1 AA_ACCIDENT_ID	Accident ID	A1	Year + country code + sequential number		
2 AA_ACCDATE	Date of accident	AZ	YYYYMMDD		
3 AA_ACCTIME	Time of accident	A3	HH:MI		
4 AA_WEATHERCOND	Weather Conditions	A6	See CADaS glossary		
5 AA_LIGHTCOND	Light Conditions	A7	See CADaS glossary		
6 AA_ACCTYPE	Combines Accident Types (w Pedestrian / w Parked veh / Single / Two veh turning / Two veh NO turnin	A8-A9-A10-A11-A12	Single_vehicle, with pedestrian, two or more vehicles, etc.		
7 AR_LATITUDE	X coordinate or Latitude	R1	See CADaS glossary		
8 AR_LONGITUDE	Y coordinate or Longitude	R2	See CADaS glossary		
9 AR REGION L1	Country Region (level 1) - text	A4	Text or Codes		
10 AR REGION L2	Country sub-Region (level 2) - Optional	A4	Text or Codes		
11 AR ROADTYPE	Combines R5-Functional Class / R11-Motorway / R12-Urban Area	R5-R11-R12	Motorway, Expressway, National Road, Local Road, etc.		
12 AR_SECTIONTYPE	Type of Road Section - combines Emergency lane / Tunnel / Bridge / Road Curve / Segmen R20-R22-R23-R25-R26 Bridge, Tunnel, Bend, Gradient, Straight, etc.				
13 AR_JUNCTIONTYPE	Junction Type	R13	See CADaS glossary		
14 AR_SPEEDLIMIT	Speed limit range	R9	0-30, 40-50, 50-70, 70-90, 90, 110, 120, 120-140, >140, no lim.		
15 AR SURFACECOND	SAR SURFACECOND Surface Conditions		See CADaS glossary		

	TRAFFIC UNIT							
	Column name	Meaning	CADAS CORRESPONDENCE	Values				
1	AA_ACCIDENT_ID	Accident ID	A1	See Accident				
2	TU_TRUNIT_ID	Traffic Unit ID within the accident	U1	Sequential Number				
3	TU_TRUNITYPE	Traffic Unit Types + Pedestrian	U2	See CADaS glossary				
4	TU_VEHSPCFNC	Special Function of the Vehicle	U3	See CADaS glossary				
5	TU_REGYEAR	Vehicle Registration Year	U10	YYYY				
6	TU_REGCOUNTRY	Vehicle Registration Country Aggregated	U17	See CADaS Glossary (UA values: National, Foreign				
7	TU_MANOEUVTYPE	Vehicle Manouevre	U11	See CADaS glossary (Turning, Overpassing, etc.)				

PERSON						
Column name	Meaning, values	CADAS CORRESPONDENCE	Values			
1 AA_ACCIDENT_ID	Accident ID	A1	See Accident			
2 TU_TRUNIT_ID	Traffic Unit ID within the accident	U1	See Traffic Unit			
3 PE_PERSON_ID	Person ID within the TU	P1	Sequential Number			
4 PE_BIRTHDATE	Date of birth YYYYMMDD	P2	YYYYMMDD			
5 PE_GENDER	Gender	P3	See CADaS glossary			
6 PE_ROADUSERTYPE	Road User Type	P6	See CADaS glossary			
7 PE_INJURYSEV	Injury Severity	P5	See CADaS glossary			
8 PE_ALCOTEST	Combines Alcohol Test variables	P7-P9	Not tested, Not Applicable, Positive, Negative, Unknown, Etc			
9 PE_NATIONALITY	Aggregated groups	P-4	See CADaS glossary (PA values: National, Foreigner EU, Foreigner outside EU, Foreigner unknown)			
10 PE_MAISINJSCA	MAIS Injury Severity scale	P-19	See CADaS glossary			



Seriously injured as reported by police Big differences between countries





CONNECTING



Description of the AIS and MAIS

The Abbreviated Injury Scale (AIS) severity score is on an ordinal scale of 1-6, with one indicating a minor injury and six being maximal (currently untreatable).

An AIS code of 9 is used to describe injuries where not enough information is available for more detailed coding.

The maximum AIS (MAIS) indicates the most severe injury that a patient sustains.





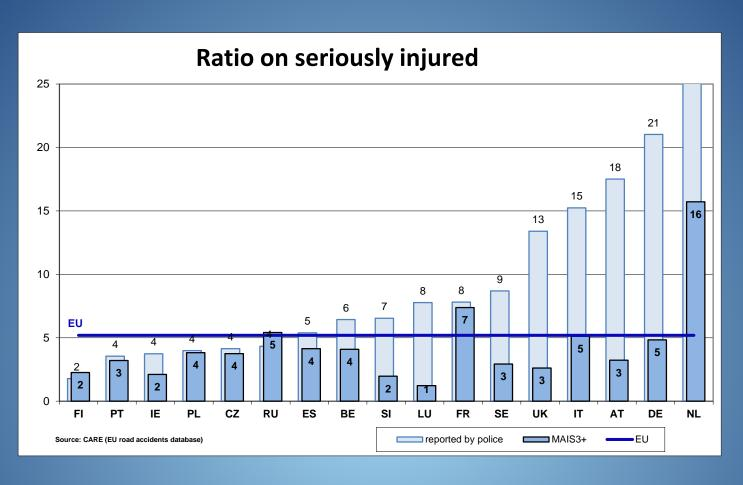
AIS codification

 Direct codification on hospital registry from experts using AIS dictionary

 Conversion from ICD codes to AIS using mapping table

The decision remains to each country

Seriously injured MAIS3+





https://ec.europa.eu/transport/road_safety/

Maria Teresa Sanz Villegas

maria-teresa.sanz-villegas@ec.europa.eu

