

UNECE Transport Statistics Activities

Alex Blackburn Secretary, Working Party on Transport Statistics

Working Party on Inland Water Transport (SC.3)
Geneva, 4-6 October 2017



Overview




- ■WP.6 in 2017
- Data Collection and Dissemination
 - IWW Statistics collected
 - New E-Road Census Map Dissemination
- Methodology
 - Transport Glossary Group of Experts





WP.6 in June 2017

- Half-day workshop on collecting rail statistics
 - Details at http://tiny.cc/UNECE-Rail-Stats
- Glossary revision process elaborated, establishing an Informal Group of Experts to provide input
- Pilot questionnaires approved/extended





Data Collection



- Web common questionnaire (with ITF/OECD and Eurostat)
 - Covers infrastructure, vehicle fleet and traffic levels
 - Road, rail, inland waterways, pipelines
 - Always open to receive data, but we now send reminders every Autumn
- Road accidents questionnaire to countries not covered by the CARE database



IWW Data

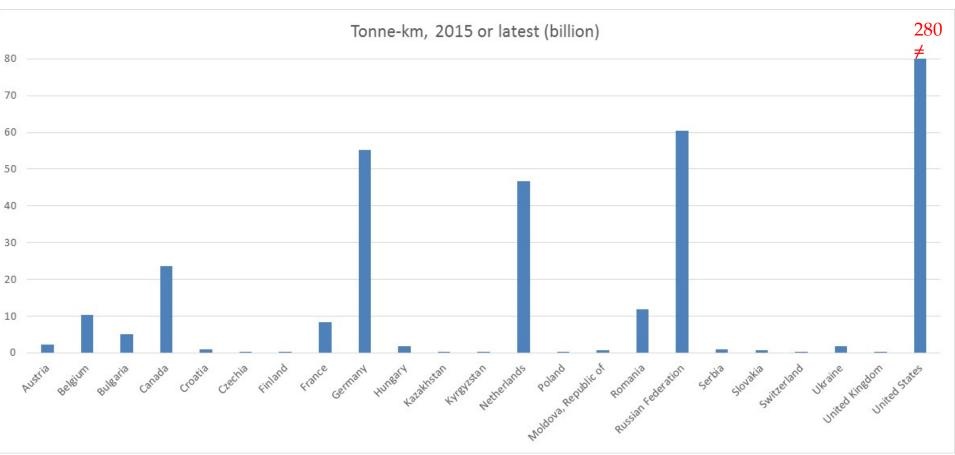


- Total tonnes carried and Tonne-km
 - Broken down by national transport, international transport (loaded and unloaded), transit by IWW, push/tow and selfpropelled vessels
- Number, power and capacity of vessels
 - Broken down by year of construction



IWW Data







Improved Data Disseminated Online



- Country data now published ~3 times a year, last update in September
- Many more indicators added, and dissemination cubes simplified in August
- Download data here: http://w3.unece.org/PXWeb/en






Two Main Publications



Inland Transport Statistics

- Latest version published in June Road Accident Statistics
 - Latest version to be published in October

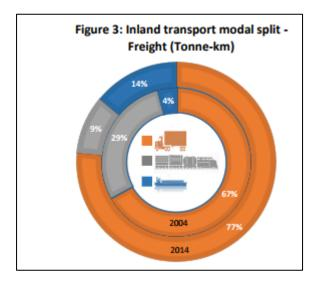


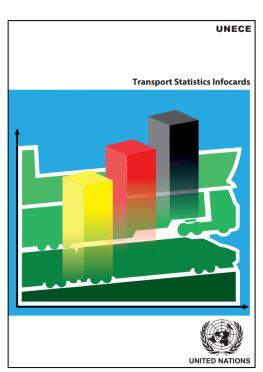
All available from https://www.unece.org/trans/resources/publications/transport-statistics.html





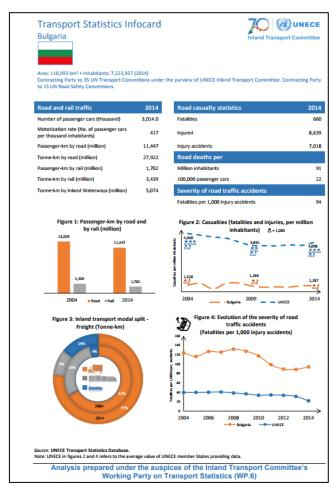
Infocards: Published with ITC





Road deaths per	
Million inhabitants	91
100,000 passenger cars	22







E-Road Census: Interactive European map






https://www.unece.org/trans/areas-of-work/transport-statistics/statistics-and-data-online/e-roads/traffic-census-map.html



Glossary Revision



- Glossary first published 1994. Joint publication with ITF and Eurostat
- Covers ALL Modes
 - Infrastructure
 - Transport equipment
 - Traffic
 - Safety
 - Ancillary topics: economic performance, employment, energy consumption
- 4th Edition published 2009. Work now starting on 5th





Glossary revision process



- Informal Group of Experts established under WP.6
- Experts from 13 countries, covering most modes (not pipeline or inter-modal), and many international organisations (incl. Sava River Basin Commission)
- Collaboration starting with review of existing definitions and agreeing process, meetings to follow; a long process expected
- More inputs from Inland Waterway Experts welcome!



Glossary revision process



New: Maritime Accidents New: Environmental Impact **New:**Passenger
Mobility

Improve geographical scope Review existing definitions





Thank you! Questions? <u>Alexander.Blackburn@UNECE.org</u> <u>stat.trans@unece.org</u>